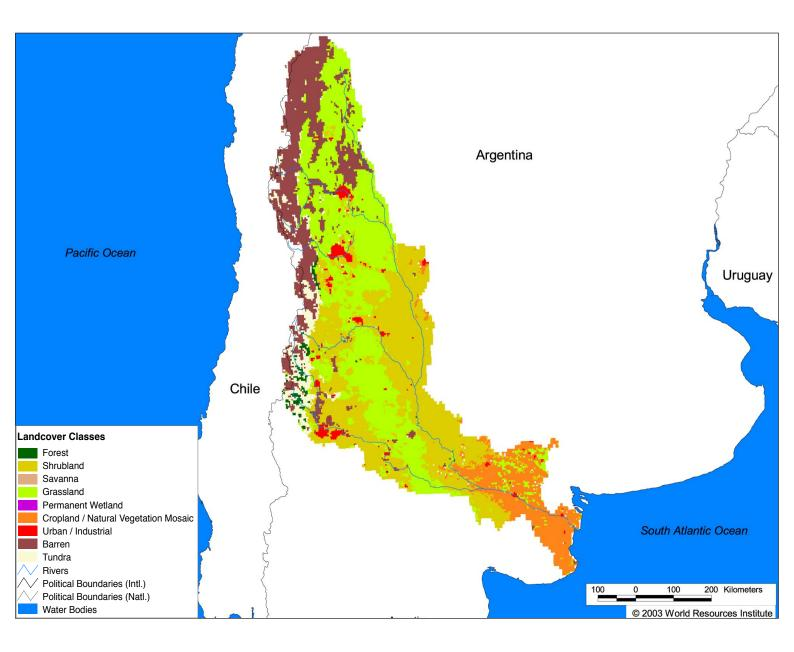


Water Resources eAtlas

Watersheds of South America **SA07** Rio Colorado



Land Cover and Use Variables

1

| Percent Forest Cover: | 1.1 |
|---|------|
| Percent Grassland, Savanna and Shrubland: | 71.2 |
| Percent Wetlands: | 2.0 |
| Percent Cropland: | 9.7 |
| Percent Irrigated Cropland: | 1.3 |
| Percent Dryland Area: | 81.7 |
| Percent Urban and Industrial Area: | 2.0 |
| Percent Loss of Original Forest Cover: | 99.9 |
| | |









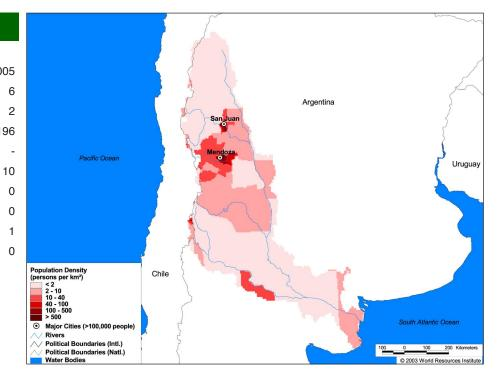


Water Resources eAtlas

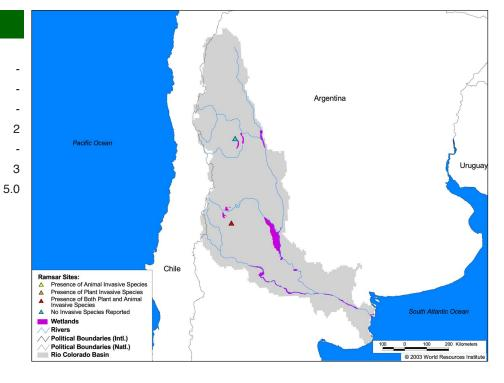
Watersheds of South America SA07 Rio Colorado

Basin Indicators

| Basin Area (sq. km): | 403,00 |
|---|--------|
| Average Population Density (people per sq. km): | |
| Number of Large Cities (>100,000 people): | |
| Water Supply per Person (1995)(m ³ /year): | 3,19 |
| Degree of River Fragmentation: | |
| Number of Dams (>15m high) in Basin: | 1 |
| Number of Dams (>150m high) in Basin: | |
| Number of Dams (>60m high) under Construction | : |
| Number of Dams (>15m high) on Main Stem of River: | |
| Number of Dams (>150m high) on Main Stem of River: | |
| | |



Biodiversity Information and Indicators







ON WE

