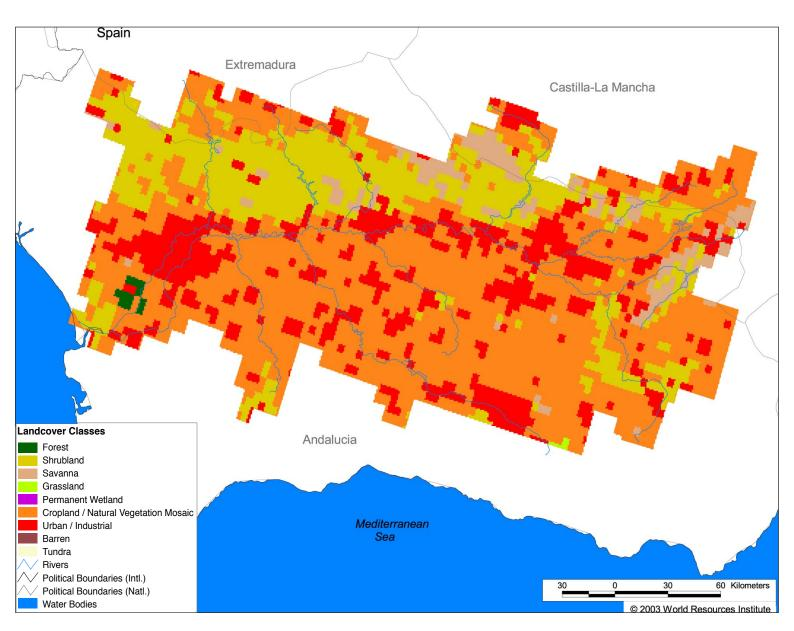


# Watersheds of Europe **E12 Guadalquivir**



### **Land Cover and Use Variables**

Percent Forest Cover:	0.5
Percent Grassland, Savanna and Shrubland:	27.2
Percent Wetlands:	3.2
Percent Cropland:	52.7
Percent Irrigated Cropland:	10.4
Percent Dryland Area:	99.9
Percent Urban and Industrial Area:	18.9
Percent Loss of Original Forest Cover:	95.5







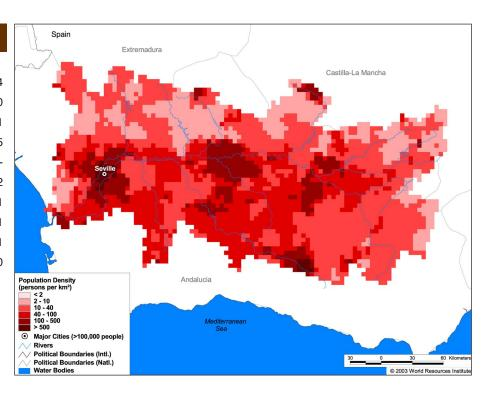




## Watersheds of Europe **E12** Guadalquivir

#### **Basin Indicators**

52,664 Basin Area (sq. km): Average Population Density (people per sq. km): 70 Number of Large Cities (>100,000 people): 1 Water Supply per Person (1995)(m<sup>3</sup>/year): 2,645 Degree of River Fragmentation: Number of Dams (>15m high) in Basin: 42 Number of Dams (>150m high) in Basin: 1 Number of Dams (>60m high) under Construction: Number of Dams (>15m high) on Main Stem of River: 11 Number of Dams (>150m high) on Main Stem of River:



### **Biodiversity Information and Indicators**

Number of Fish Species: 29

Number of Fish Endemics: 1

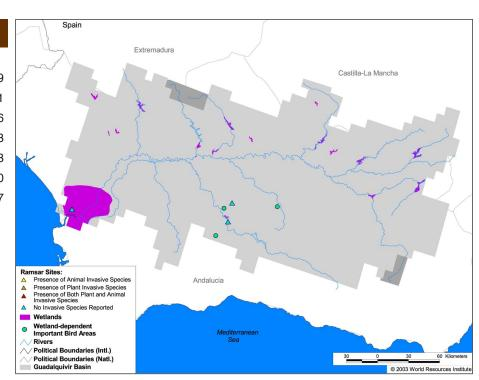
Number of Amphibian Species: 16

Number of Ramsar Sites: 3

Number of Wetland-Dependent IBAs: 3

Number of Endemic Bird Areas: 0

Percent Protected Area: 13.7



Guadalquivir Hydrologic Basin Authority: http://www.chguadalquivir.es/







